

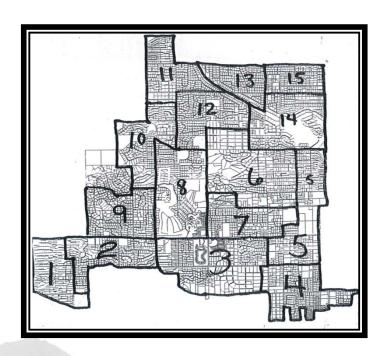
## **Purpose of Presentation**

- Pavement Management Overview
- Approval of Funds for Annual Pavement Preservation Project
- ☐ Maintenance District 10, 13 & 15
- ☐ Program Schedule
- □ Future Proofing
- Project Cost Summary
- Questions



## **Pavement Management Statistics**

- ☐ Maintain 145 linear street miles
- ☐ Town is divided into 15 maintenance districts
- ☐ Each district averages 9.4 linear miles
- ☐ Goal: To apply surface treatments to three districts annually





## **Pavement Management Process**

- ☐ Collect street surface data every 5 years
- □ Data is collected using a Road Surface Tester truck
- All of the data collected is entered into a pavement maintenance database
- □ Streets are then assigned a Pavement Condition Index rating (PCI) from 0 to 100
- Based on the PCI rating, staff determines which pavement treatment is required.



## **Maintenance District #13**

- **Boundaries:** Invergordon Road east to 56<sup>th</sup> Street and Doubletree Ranch Road north to Mountain View Road
- □ Pavement: 6.3 linear miles of streets with an average Pavement Condition Index (PCI) rating of 51
- ☐ American Disability's Act (ADA) curb ramp modifications:
  - ➤ U.S. Department of Justice & U.S. Department of Transportation require ADA ramps updated to the new specifications
  - > Staff will update 6 ADA ramps in district 13 prior to the asphalt mill & overlay project
- □ Recommendation: Full mill and 1½ asphalt overlay and update 6 ADA Ramps

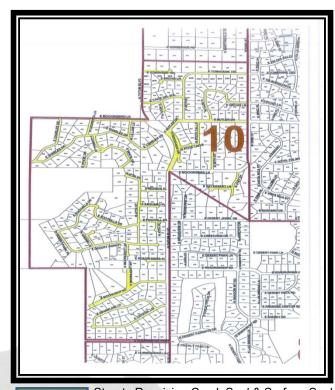


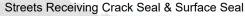
Streets Receiving a Mill & Overlay



## **Maintenance District #10**

- **Boundaries:** Tomahawk Trail south to Crystal Lane and 52<sup>nd</sup> Street west to Charles Drive
- Pavement: 7.6 linear miles of streets with an average PCI rating of 86
- Recommendation: The streets in this district require crack seal and high density mineral bond Polymer Modified Masterseal (PMM) surface treatment

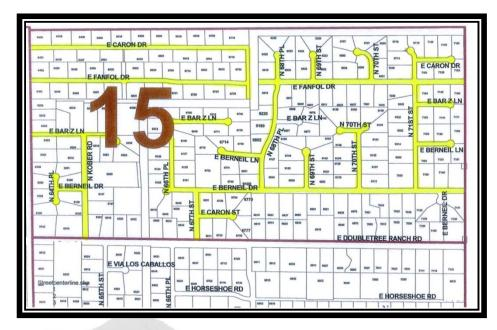






## **Maintenance District #15**

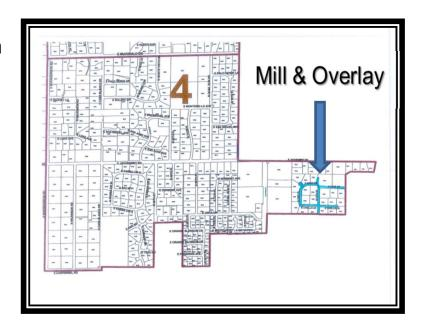
- Boundaries: Caron Drive south to Doubletree Ranch Road and Invergordon Road east to Scottsdale Road
- Pavement: 4.75 linear mile of streets with an average PCI rating of 86
- Recommendation: The streets in this district require crack seal and high density mineral bond (PMM) surface treatment



Streets Receiving Crack Seal & Surface Seal

### FY18/19 Maintenance District 4

- ☐ This project was completed in conjunction with the completion of APS District 30 utility undergrounding project
- ☐ Carry over \$142,586.00 from FY 17/18
  Pavement Maintenance Budget
- ☐ The cost to overlay APS District 30 in Maintenance District 4 was \$120,267.00.





## FY18/19 Asphalt Overlay & Surface Seal Schedule

- ☐ Crack seal in Maintenance District 10 & 15:
  - Begin February 2019
  - ☐ Estimated completion March 2019
- **☐** Application of surface seal for Maintenance District 10 & 15:
  - ☐ Begin March 2019
  - ☐ Estimated completion May 2019
- □ Asphalt Mill & Overlay Maintenance District 13:
  - ☐ Begin mill and asphalt overlay on April 2019
  - Estimated completion June 2019



## **Future-Proofing**

#### **Installing Conduit While Streets Are Exposed**

- □ The installation of conduit could be scheduled to coincide with future pavement maintenance projects, while streets are exposed for Mill and Overlay work, if areas of need are identified.
- □ Public Works will work with IT, and other departments as needed, to identify possible areas for conduit locations.
- Moving forward, the annual pavement maintenance program will include the identification of possible conduit installation locations.



# FY18/19 Pavement Maintenance Budget \$1,682,586.00

#### **Cost Summary:**

- ☐ Mill and Overlay Cost Maintenance District 4: \$120,267.00
- ☐ Cost for Asphalt Mill & Overlay District 13: \$1,106,970.00
- ☐ Cost for Crack Seal & PMM Districts 10 & 15: \$453,509.00
- ☐ Total Expenditures for FY18/19: \$1,680,746.00



# Questions?

