VICINITY MAP

(NOT-TO-SCALE)

REPLAT

AMENDED 7000 EAST LINCOLN - PARCEL C - AMEDNDED I

A REPLAT OF AMENDED 7000 EAST LINCOLN - PARCEL C, AS RECORDED IN BOOK 1396 OF MAPS, PAGE 24, MARICOPA COUNTY RECORDS, BEING SITUATED IN THE NORTHEAST QUARTER OF SECTION 10, TOWNSHIP 2 NORTH, RANGE 4 EAST OF THE GILA AND SALT RIVER BASE AND MERIDIAN, MARICOPA COUNTY, ARIZONA





ulta

0 B 8

ARC

10-RE

RICHARD G ALCOCER .

AMEND

SHEET OF CVL Contact: HEIDI TILSON 'L Project #: 01-0268901

NOTES

- 1. ALL ELECTRIC, NATURAL GAS, TELEPHONE AND CABLE TV SERVICE LINES WILL BE INSTALLED UNDERGROUND EXCEPT AS REQUIRED BY THE UTILITY PROVIDERS.
- 2. CONSTRUCTION WITHIN UTILITY EASEMENTS, EXCEPT BY PUBLIC AGENCIES AND UTILITY COMPANIES SHALL BE LIMITED TO WOOD AND WIRE OR REMOVABLE SECTION TYPE FENCING AND MUST BE IN CONFORMANCE WITH APPLICABLE DEED RESTRICTIONS, TOWN CODES, AND MAG SPECS AND STANDARD DETAILS.
- THE ELEVATION OF ANY PAD FOR A BUILDING OR STRUCTURE WITHIN THE BASE FLOOD LIMITS OF AN AREA OF SPECIAL HAZARD MUST BE IN ACCORDANCE WITH ARTICLE 5-11 OF THE TOWN OF PARADISE VALLEY TOWN CODE, FLOODPLAIN
- 4. TRACT A IS A PRIVATE DRIVE. TRACT A CONTAINS EASEMENTS FOR PRIVATE SEWER LINES, PUBLIC & PRIVATE WATER LINES, NATURAL GAS, ELECTRIC, TELEPHONE, CABLE TELEVISION, DRAINAGE, REFUSE COLLECTION, AND EMERGENCY AND SIMILAR SERVICE TYPE VEHICLES.
- 5. THE DEVELOPMENT OF THE LOTS IN "AMENDED 7000 EAST LINCOLN PARCEL C" IS PURSUANT TO THE AMENDED AND RESTATED DEVELOPMENT AGREEMENT, AND COVENANT RUNNING WITH THE LAND, AND RELEASE RECORDED IN THE OFFICIAL RECORDS OF MARICOPA COUNTY AT DOCUMENT NUMBER 2016-00048361 AND PURSUANT TO SPECIAL USE PERMIT NO. 15-01 ISSUED BY THE TOWN OF PARADISE VALLEY.
- BUILDING HEIGHTS ARE PURSUANT TO SPECIAL USE PERMIT NO. 15-01 ISSUED BY THE TOWN OF PARADISE VALLEY.
- CC&R'S FOR THIS DEVELOPMENT ARE AS PER THE FIRST AMENDED AND RESTATED DECLARATION OF COVENANTS, CONDITIONS, LIENS AND RESTRICTIONS FOR 7000 EAST LINCOLN RESORT COMMUNITY AS RECORDED IN DOCUMENT NO. 2017-0193183 M.C.R.
- 8. INDIVIDUAL TRACTS OR LOTS CAN INCLUDE POOLS OR OTHER AMENITIES IN CONFORMANCE WITH APPROVED SPECIAL USE PERMIT (SUP-15-01)
- 9. THOSE PORTIONS OF TRACT B AND LOT 34 WHICH WILL BE DRIVABLE SURFACES TO BE UTILIZED ONLY BY EMERGENCY VEHICLES SHALL BE CONSTRUCTED WITH MATERIALS TO BE APPROVED BY THE FIRE MARSHAL
- 10. LOTS 6 THROUGH 17, INCLUSIVE, AND LOTS 26 THROUGH 30, INCLUSIVE, ARE TO BE SINGLE-STORY LIMITED TO A MAXIMUM HEIGHT OF 20 FEET.
- 11. TWO TREES PER LOT SHALL BE PLANTED WITHIN THE 35' LANDSCAPE EASEMENT ON LOTS 26, 27, AND 28,
- 12. ACCESSORY STRUCTURES WITH LIVEABLE SQUARE FOOTAGE ON LOTS 6 THROUGH 17, INCLUSIVE, AND LOTS 26 THROUGH 32, INCLUSIVE, SHALL HAVE A REAR YARD SETBACK OF 20 FEET.
- 13. NO STRUCTURES OR WALLS MAY BE CONSTRUCTED WITHIN THE EMERGENCY ACCESS EASEMENT OVER THE CORNER OF LOT 34.

BASIS OF BEARING

THE BASIS OF BEARINGS FOR THIS SURVEY IS NORTH 00°18'21" EAST ALONG THE WEST LINE OF THE NORTHEAST QUARTER OF SECTION 10, TOWNSHIP 2 NORTH, RANGE 4 EAST OF THE GILA AND SALT RIVER MERIDIAN, ACCORDING TO BOOK 1022 OF MAPS, PAGE 23, MARICOPA COUNTY RECORDS.

DRAINAGE EASEMENT RESTRICTIONS

PURSUANT TO A.R.S. 9-463.01 (C), AND SECTION 6-4 (E)(J), 8-7-1 ET. SEQ. AND 6-3-8 OF THE CODE OF ORDINANCES OF THE TOWN OF PARADISE VALLEY, DRAINAGE EASEMENTS ARE FOR THE PURPOSE OF ALLOWING STORM, FLOOD AND OTHER WATERS TO PASS OVER, UNDER, OR THROUGH THE LAND SET ASIDE FOR SUCH EASEMENTS, AND NOTHING WHICH MAY, TO ANY DEGREE, IMPEDE OR OBSTRUCT THE FLOW OF SUCH WATER, SHALL BE CONSTRUCTED, PLACED, PLANTED OR ALLOWED TO GROW ON OR IN SUCH EASEMENTS. THE MAINTENANCE AND CLEARING OF THESE DRAINAGE EASEMENTS SHALL BE THE SOLE RESPONSIBILITY AND DUTY OF THE HOMEOWNERS ASSOCIATION. HOWEVER, THE TOWN OF PARADISE VALLEY, A MUNICIPAL CORPORATION, MAY, IF THE TOWN DEEMS IT TO BE IN THE BEST INTERESTS OF THE HEALTH, SAFETY, OR WELFARE OF THE TOWN OF PARADISE VALLEY, CONSTRUCT AND/OR MAINTAIN DRAINAGE FACILITIES ON OR UNDER SUCH EASEMENTS. AGENTS AND EMPLOYEES OF THE TOWN OF PARADISE VALLEY SHALL HAVE FREE ACCESS TO AND FROM ALL PORTIONS OF SUCH EASEMENTS AT ALL TIMES.

100 YEAR ASSURED WATER SUPPLY

THE AREA PLATTED HEREON LIES WITHIN THE DOMESTIC WATER SERVICE AREA OF EPCOR WATER ARIZONA INC. - PARADISE VALLEY WHICH IS DESIGNATED AS HAVING AN ASSURED WATER SUPPLY PURSUANT TO SECTION 45-576 ARIZONA REVISED STATUTES AS PER ARIZONA DEPARTMENT OF WATER RESOURCES CERTIFICATE NUMBER 27-700892.0000 DATED OCTOBER 18, 2016.

LEGEND

(UNLESS OTHERWISE NOTED).

———— INDICATES FOUND 1/2" IRON PIPE (UNLESS OTHERWISE NOTED).

INDICATES CORNER OF THIS SUBDIVISION - SET SURVEY MARKER — PER M.A.G. STD DET. 120-1, TYPE "C" MODIFIED (UNLESS) OTHERWISE NOTED).

CENTERLINE MONUMENTATION AND STREET ADDRESSING CHANGE - SET BRASS CAP FLUSH UPON COMPLETION OF JOB PER M.A.G. STD. DTL. 120, TYPE "B" (UNLESS OTHERWISE NOTED)

INDICATES CENTERLINE MONUMENT

INDICATES ACRES

INDICATES CURVE NUMBER

INDICATES PUBLIC UTILITY EASEMENT

INDICATES PEDESTRIAN ACCESS EASEMENT

INDICATES VEHICULAR NON-ACCESS EASEMENT

INDICATES SIDEWALK, WALL AND LANDSCAPE EASEMENT INDICATES BUILDING SETBACK LINE

INDICATES HOME OWNER ASSOCIATION

INDICATES ASSESSSOR PARCEL NUMBER

INDICATES EXISTING

INDICATES RIGHT OF WAY

INDICATES SIGHT VISIBILITY TRIANGLE EASEMENT - 30' X 30'

INDICATES EAST SIERRA VISTA DRIVE

BVD INDICATES EAST BELLA VITA DRIVE

INDICATES SINGLE-STORY LIMITED LOT

INDICATES FRONT OF LOT

---- INDICATES RECORDED LOT LINES

UTILITY PROVIDERS

SEWER TOWN OF PARADISE VALLEY

WATER **EPCOR WATER**

GROSS DENSITY

PRIVATE DRIVE (TRACT A)

NET DENSITY

TELEPHONE COX COMMUNICATIONS/CENTURY LINK COX COMMUNICATIONS CABLE

GAS **SOUTHWEST GAS**

ELECTRIC ARIZONA PUBLIC SERVICE

SITE TABLE		
GROSS AREA	17.329	754,841 SQ FT
NET AREA	17.329	754,841 SQ FT
ZONING	SUP-RESORT	
YIELD	39	100%
LOTS 10,000 - 15,000 SF	13	33%
LOTS GREATER THAN 15,000 SF	26	67%

2.25

2.25

2.945

DU/AC

DU/AC

AC

MAIN BUILDING SETBACKS			
FRONT YARD	FIRST FLOOR	20'	
FRONT TARD	SECOND FLOOR	25'	
CIDE VADD	LOTS GREATER THAN 15,000 SF	15' EACH SIDE	
SIDE YARD	LOTS 10,000 - 15,000 SF	20' TOTAL (NOT LESS THAN 5')	
REAR YARD	FIRST FLOOR	20'	
INLAIN TAND	SECOND FLOOR	35'	

ACCESSORY BUILDING SETBACKS		
FRONT YARD	10'	
SIDE YARD	5'	
SIDE YARD	10'	
	(ABUTTING A STREET)	
REAR YARD	*10'	
* REFER TO NOTE NO. 12 REGARDING ACCESSORY		

STRUCTURES WITH LIVEABLE SQUARE FOOTAGE.

OWNER

FIVE STAR RESORT OWNER, LLC 6720 N. SCOTTSDALE ROAD SUITE 130 SCOTTSDALE, ARIZONA 85253 PHONE: (480) 603-1387 CONTACT: GERALD C. AYOUB EMAIL: JERRYA@FIVESTARDEVELOPMENT.COM

ENGINEER

CVL CONSULTANTS, INC 4550 NORTH 12TH STREET PHOENIX. ARIZONA 85014 PHONE: (602) 264-6831 FAX: (602) 264-0938 CONTACT: HEIDI TILSON EMAIL: HTILSON@CVLCI.COM

CERTIFICATION

THIS IS TO CERTIFY THAT (1) THE SURVEY OF THE PREMISES DESCRIBED AND PLATTED HEREIN WERE MADE UNDER MY DIRECTION DURING THE MONTH OF NOVEMBER 2015, AND (2) THIS PLAT IS CORRECT AND ACCURATE, AND (3) THE MONUMENT OR MONUMENTS SHOWN HEREIN HAVE BEEN LOCATED AS DESCRIBED

RICHARD G. ALCOCER **REGISTRATION NUMBER 33851** 4550 N. 12TH STREET PHOENIX, ARIZONA 85014 (602)-264-6831 CVLSURVEY@CVLCI.COM

APPROVAL

APPROVED BY THE TOWN COU	NCIL OF THE TOWN OF PARADISE VALLEY, ARIZONA THIS
DAY OF	, 2018.
BY: MAYOR	<u></u>
WATOR	
ATTEST:	

ACKNOWLEDGEMENT

TOWN ENGINEER

PLANNING DIRECTOR

STATE OF ARIZONA)) SS	
COUNTY OF MARICOP	,	
ON THIS THE	DAY OF	, 2018, BEFORE ME
AN ARIZONA LIMITED AUTHORIZED AGENT,) BE AN AUTHORIZED AGE LIABILITY COMPANY, AND	NT OF FIVE STAR RESORT OWNER, LLC, ACKNOWLEDGED THAT HE/SHE, AS THE D TO DO SO, EXECUTED THE FOREGOING
IN WITNESS WHEREO	F:	

LUEDEDVOET ANGUAND AND OFFICIAL OF AL		
I HEREBY SET MY HAND AND OFFICIAL SEAL		
BY:MY COMMISSION EXPIRES:		
NOTARY PUBLIC DATE		

DEDICATION

STATE OF ARIZONA COUNTY OF MARICOPA

KNOW ALL MEN BY THESE PRESENTS

THAT FIVE STAR RESORT OWNER, LLC, AN ARIZONA LIMITED LIABILITY COMPANY ("FIVE STAR"), AS OWNER, HEREBY PUBLISHES THIS REPLAT FOR "AMENDED 7000 EAST LINCOLN - PARCEL C - AMENDED I", A REPLAT OF AMENDED 7000 EAST LINCOLN - PARCEL C. AS RECORDED IN BOOK 1396 OF MAPS. PAGE 24. MARICOPA COUNTY RECORDS. BEING EAST OF THE GILA AND SALT RIVER BASE AND MERIDIAN, MARICOPA COUNTY, ARIZONA. AS SHOWN AND PLATTED HEREON AND HEREBY PUBLISHES THIS PLAT AS AND FOR THE REPLAT OF "AMENDED 7000 EAST LINCOLN - PARCEL C" AND HEREBY DECLARES THAT SAID PLAT SETS FORTH THE LOCATION AND GIVES THE DIMENSIONS OF THE LOTS, TRACTS AND EASEMENTS CONSTITUTING SAME AND THAT EACH LOT AND TRACT SHALL BE KNOWN BY THE NUMBER OR LETTER THAT IS GIVEN TO EACH, RESPECTIVELY, ON SAID PLAT.

FIVE STAR RESORT OWNER, LLC, AN ARIZONA LIMITED LIABILITY COMPANY ("FIVE STAR"), AS OWNER, HEREBY DEDICATES TO THE WATER, SEWER, NATURAL GAS, ELECTRIC, TELEPHONE, AND CABLE TELEVISION UTILITY PROVIDERS THOSE PUBLIC UTILITY EASEMENTS (P.U.E) AS SHOWN ON THIS PLAT AND HEREBY DEDICATES THOSE AREAS UNDER AND ACROSS THOSE AREAS AS SHOWN. THE PUBLIC UTILITY EASEMENTS AS ARE FOR THE INSTALLATION, MAINTENANCE, REPAIR AND/OR REMOVAL OF PUBLIC AND PRIVATE WATERLINES, SEWER LINES, NATURAL GAS, ELECTRIC, TELEPHONE, AND CABLE TELEVISION UTILITIES STRICTLY AS NECESSARY TO PROVIDE SUCH UTILITY SERVICES

TRACTS "A" AND "B" ARE DESIGNATED FOR THE PURPOSES SHOWN HEREON AND ARE COMMUNITY ASSOCIATION, INC., OR OTHER ASSOCIATION CREATED PURSUANT TO THE CC&RS (DEFINED BELOW), AND MAINTAINED PURSUANT TO A DECLARATION OF COVENANTS, CONDITIONS AND RESTRICTIONS TO BE RECORDED IN THE OFFICIAL RECORDS OF MARICOPA COUNTY HEREAFTER (THE "CC&RS")

TRACT "A" IS A PRIVATE DRIVE. TRACT "A" CONTAINS EASEMENTS FOR PRIVATE SEWER LINES. PUBLIC & PRIVATE WATER LINES. NATURAL GAS. ELECTRIC. TELEPHONE. CABLE TELEVISION. DRAINAGE. REFUSE COLLECTION. AND EMERGENCY AND SIMILAR SERVICE TYPE VEHICLES AND WILL BE OWNED BY FIVE STAR RESORT OWNER, LLC, OR 7000 EAST LINCOLN RESORT COMMUNITY ASSOCIATION. INC., OR OTHER ASSOCIATION CREATED PURSUANT TO THE CC&RS, AND MAINTAINED PURSUANT TO THE CC&RS.

AN EASEMENT FOR PRIVATE WATERLINE, AND EMERGENCY AND SERVICE TYPE VEHICLE ACCESS IS HEREBY DEDICATED TO THE PUBLIC. SOLELY FOR THE FOREGOING PURPOSES, OVER TRACT "B".

AN EASEMENT FOR EMERGENCY AND SERVICE TYPE VEHICLE ACCESS IS HEREBY DEDICATED TO THE PUBLIC, SOLELY FOR THE FOREGOING PURPOSES, AS SHOWN ON

A PERPETUAL, NON-EXCLUSIVE, UTILITY EASEMENT ("EASEMENT") AS DESCRIBED IN THIS PLAT IS GRANTED TO EPCOR WATER ARIZONA INC., AN ARIZONA CORPORATION AND ITS SUCCESSORS AND ASSIGNS (COLLECTIVELY "GRANTEE"), TO CONSTRUCT, OPERATE, AND MAINTAIN WATER LINES AND APPURTENANT FACILITIES (COLLECTIVELY, "FACILITIES") UPON, ACROSS, OVER, AND UNDER THE SURFACE OF THE UTILITY EASEMENTS CREATED BY THIS PLAT (THE "EASEMENT AREA"), TOGETHER WITH THE RIGHT TO OPERATE. REPAIR. REPLACE. MAINTAIN. AND REMOVE THE FACILITIES: TO ADD OR TO ALTER THE FACILITIES WITHIN THE EASEMENT AREA, AND TO PROVIDE GRANTEE WITH REASONABLE INGRESS AND EGRESS TO THE FACILITIES AS NECESSARY. GRANTEE WILL HAVE UNRESTRICTED ACCESS TO THE EASEMENT AREA FOR THE ACTIVITIES DESCRIBED ABOVE AND FORMAL NOTIFICATION OR APPROVAL BY ANY ASSOCIATION PRIOR TO ACCESSING THE EASEMENT WILL NOT BE REQUIRED. GRANTOR SHALL NOT ERECT OR CONSTRUCT OR PERMIT TO BE ERECTED OR CONSTRUCTED ANY BUILDING STRUCTURE OR SIMILAR IMPROVEMENT WITHIN THE LIMITS OF THE EASEMENT GRANTED HEREIN, GRANTOR SHALL NOT, NOR PERMIT, THE GRADE OVER GRANTEE'S FACILITIES TO BE SUBSTANTIALLY ALTERED WITHOUT, IN EACH INSTANCE, THE PRIOR WRITTEN CONSENT OF GRANTEE, AND GRANTOR AGREES THAT NO OTHER PIPES OR CONDUITS SHALL BE PLACED WITHIN THE PREMISES SUBJECT TO THE EASEMENT GRANTED HEREIN, EXCEPT PIPES CROSSING GRANTEE'S FACILITIES AT RIGHT ANGLES, IN WHICH CASE, A MINIMUM VERTICAL DISTANCE OF TWO (2) FEET (AS MEASURED FROM THE CLOSEST POINTS ON THE OUTSIDE EDGES) SHALL BE MAINTAINED BETWEEN GRANTEE'S FACILITIES AND SUCH OTHER PIPES OR CONDUITS. UNLESS GRANTEE EXPRESSLY CONSENTS IN WRITING OTHERWISE, ANY AND ALL SEWER PIPES CROSSING THE EASEMENT GRANTED HEREIN SHALL BE LAID BELOW GRANTEE'S FACILITIES. NOTWITHSTANDING ANYTHING TO THE CONTRARY HEREIN, GRANTOR SHALL HAVE THE RIGHT TO CONSTRUCT AND ERECT FENCES, TO INSTALL LANDSCAPING, PARKING FACILITIES AND DRIVEWAYS, AND TO ESTABLISH OTHER USES WHICH ARE NOT INCONSISTENT WITH USES WITHIN THE LIMITS OF SAID EASEMENT IN A MANNER WHICH WILL NOT UNREASONABLY INTERFERE WITH GRANTEE'S ACCESS TO THE FACILITIES.

IN WITNESS WHEREOF:

FIVE STAR RESORT OWNER, LLC, AN ARIZONA LIMITED LIABILITY COMPANY, AS OWNER OF THE LAND DESCRIBED HEREIN, HAS CAUSED ITS NAME TO BE AFFIXED AND THE SAME TO BE ATTESTED BY THE SIGNATURE OF THE UNDERSIGNED DULY AUTHORIZED OFFICER.

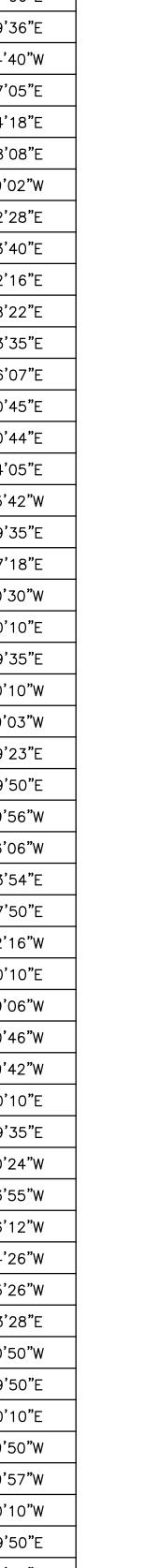
FIVE STAR RESORT OWNER, LLC, AN ARIZONA LIMITED LIABILITY COMPANY

BY:	DATE:
MANAGER	
ITS: AUTHORIZED SIGNATORY	

GROSS AREA = 17.329 ACRE

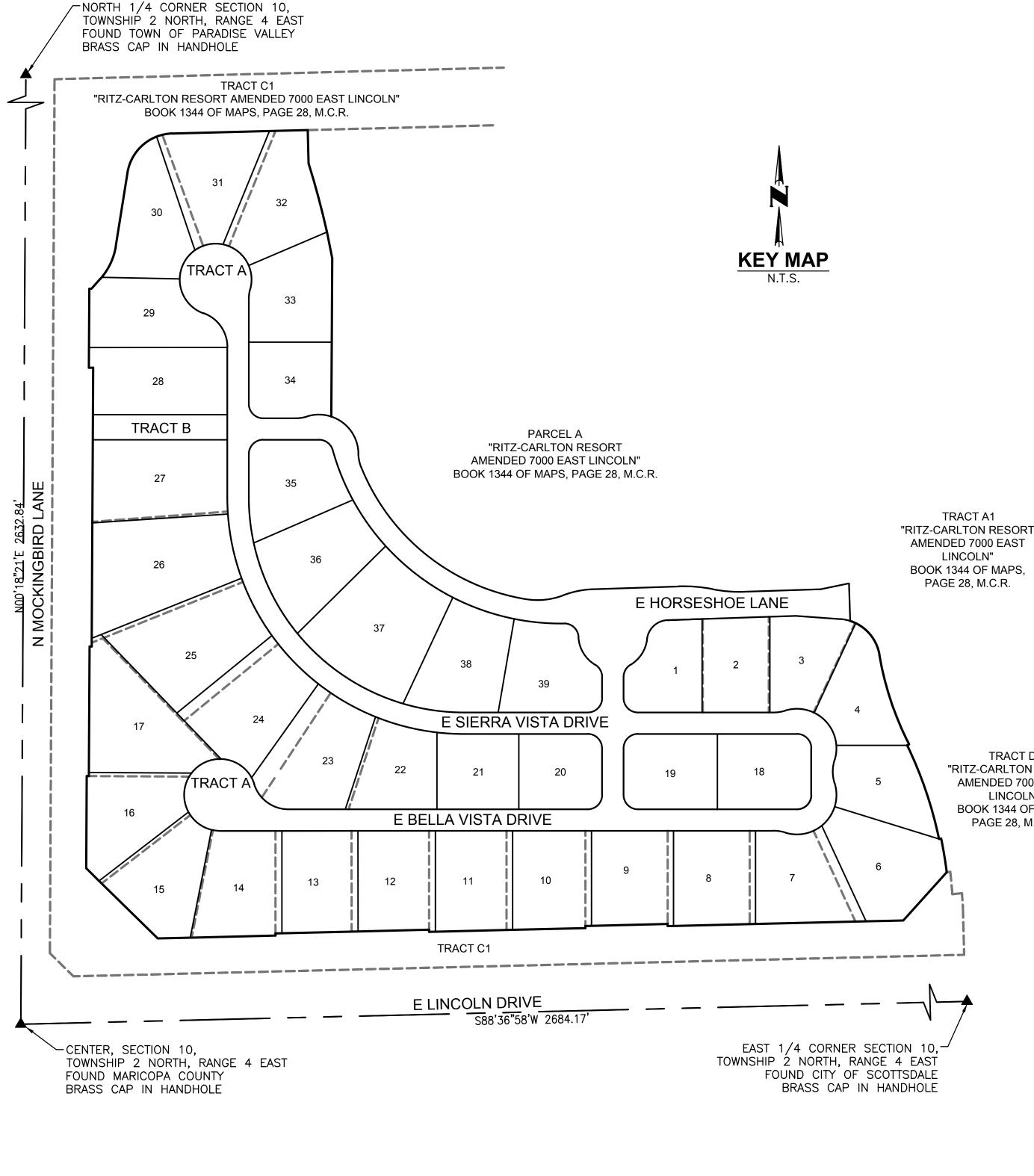
TABI F

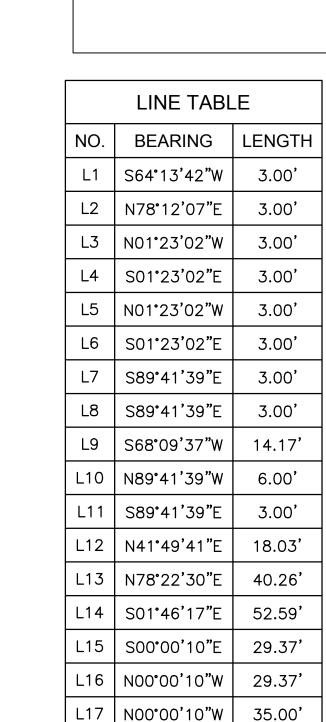
SEE SHEET 2 FOR CURVE TABLE AND LINE TABLE SEE SHEET 3 FOR LOT AREA CVL File #:



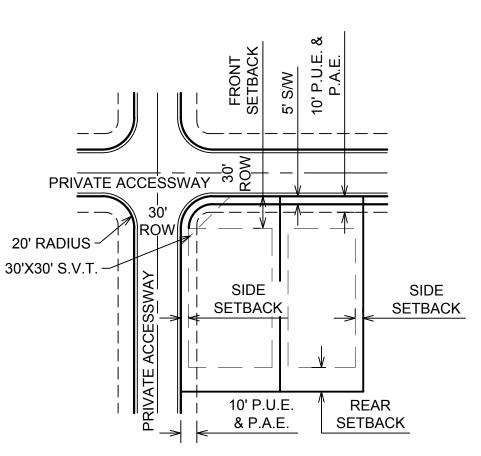
(VERTICAL CURB)

N.T.S.





COUNTY RECORDER



L18 | S89°59'50"W | 31.29'

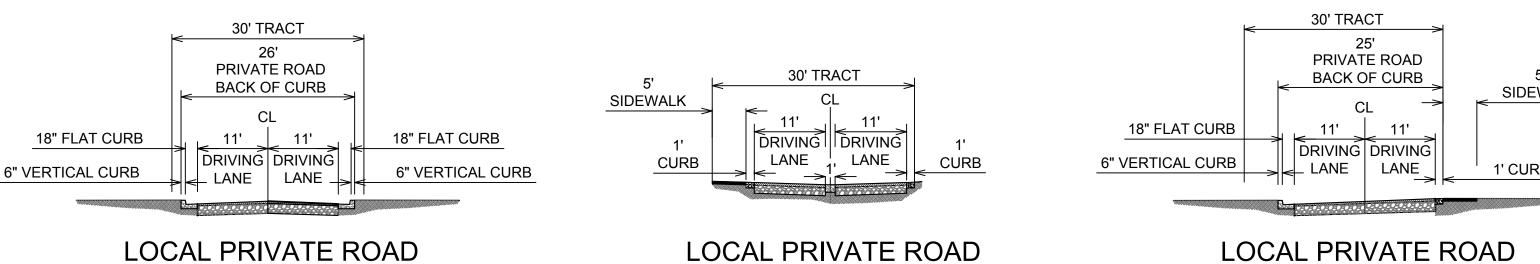
TYPICAL LOT LAYOUT FOR MAIN RESIDENCE ONLY


N.T.S.

20' FIRST FLOOR, 25' SECOND FLOOR 15' EACH SIDE FOR LOTS > 15,000 S.F. 20' TOTAL FOR LOTS 10,000-15,000 S.F

(NO LESS THAN 5' EACH SIDE)

20' FIRST FLOOR, 35' SECOND FLOOR





ulta

00

ARCEL

OLN -

000

AMENDED

SHEET OF VL Contact: HEIDI TILSON L Project #: 01-0268901

SEE SHEET 3 FOR LOT AREA

SEE SHEET 1 FOR LEGEND AND VL File #: TABLE

C26 C30 31.56 C32 | 518.36 C33 C34 | 232.09' C35 C36 C37 C38 C39 C40 C41 C42 C43 C44 C45 C46 471.24 C48 C49 C50 31.42 C51 C52 C53 C54 C55 5.90' 55.00' 006'08'31" 2.95'

LOCAL PRIVATE ROAD (INVERTED CROWN) N.T.S.

SIDEWALK 1' CURB

> LOCAL PRIVATE ROAD (SUPER ELEVATED)

> > N.T.S.

TRACT D1

"RITZ-CARLTON RESORT

AMENDED 7000 EAST

LINCOLN"

BOOK 1344 OF MAPS

PAGE 28, M.C.R.

