









CONCEPTUAL PERSPECTIVE RENDERING ALONG STANFORD DRIVE






CONCEPTUAL PERSPECTIVE RENDERING FROM 37TH PLACE AND STANFORD DRIVE



Revised elevation to mimic the contours of Camelback Mtn as suggested



WEST ELEVATION

SCALE = 1" = 10'-0"

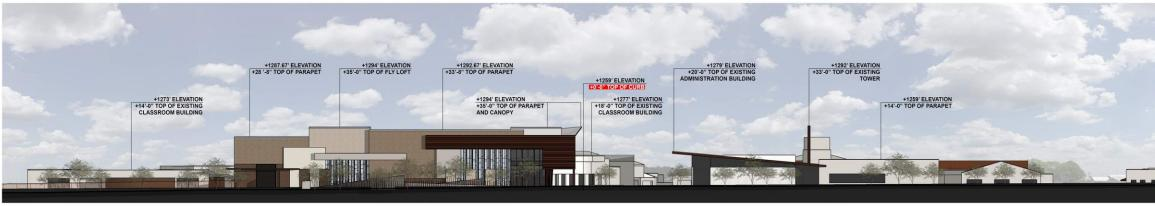
SCALE = 1" = 10'-0"





1 - CONCEPTUAL PERSPECTIVE RENDERING ON STANFORD DRIVE LOOKING EAST





EXISTING PHOENIX COUNTRY DAY SCHOOL NEW COMMUNITY PERFORMING ARTS CENTER EXISTING PHOENIX COUNTRY DAY SCHOOL

PAC height of neighboring church and 3ft

lower than the PCDS Basketball Building





1 - SITE SECTION/ ELEVATION ON STANFORD DRIVE LOOKING SOUTH

negative visual impact neighbors or those driving by



STANFORD DRIVE LOOKING EAST EXISTING CONDITIONS

SCALE: N.T.S



STANFORD DRIVE LOOKING EAST EXISTING CONDITIONS

SCALE: N.



EXHIBIT 1 - PROPOSED PERFORMING ARTS CENTER PERSPECTIVE PHOTO MATCH LOOKING EAST

SCALE: N.



EXHIBIT 2 - PROPOSED PERFORMING ARTS CENTER PERSPECTIVE PHOTO MATCH LOOKING EAST



KEY PLAN

BOME N.T.



negative visual impact neighbors or those driving by



STANFORD DRIVE LOOKING EAST EXISTING CONDITIONS

SCALE: N.T.S.



STANFORD DRIVE LOOKING WEST EXISTING CONDITIONS

SCALE: N.T.:

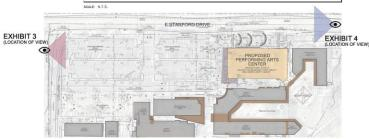


EXHIBIT 3 - PROPOSED PERFORMING ARTS CENTER PERSPECTIVE PHOTO MATCH LOOKING EAST

SCALE: N.



EXHIBIT 4 - PROPOSED PERFORMING ARTS CENTER PERSPECTIVE PHOTO MATCH LOOKING WEST



KEY PLAN

BOME N





Thank you for your continued support of this 50-year old Paradise Valley Point of Pride